City of Richmond



SELENA CUFFEE-GLENN CHIEF ADMINISTRATIVE OFFICER

"SIC ITUR AD ASTRA"
SUCH IS THE WAY TO THE STARS

November 2, 2016

Mr. Christopher Beschler, Director Department of General Services Commonwealth of Virginia 1100 Bank Street, Suite 420 Richmond, VA 23219

Re: Notice of Assessed Valuation

Dear Mr. Beschler:

Subject to the approval of City Council, and any applicable law, the City intends to convey to the Commonwealth of Virginia a gift of approximately 1,250 square feet of property on Brown's Island for the purposes of locating the *Virginia Emancipation Proclamation and Freedom Monument*. The property has an assessed value of \$35,000.


If you have any questions or require additional information, please contact me directly.

Sincerely,

Selena Cuffee-Glenn

Chief Administrative Officer

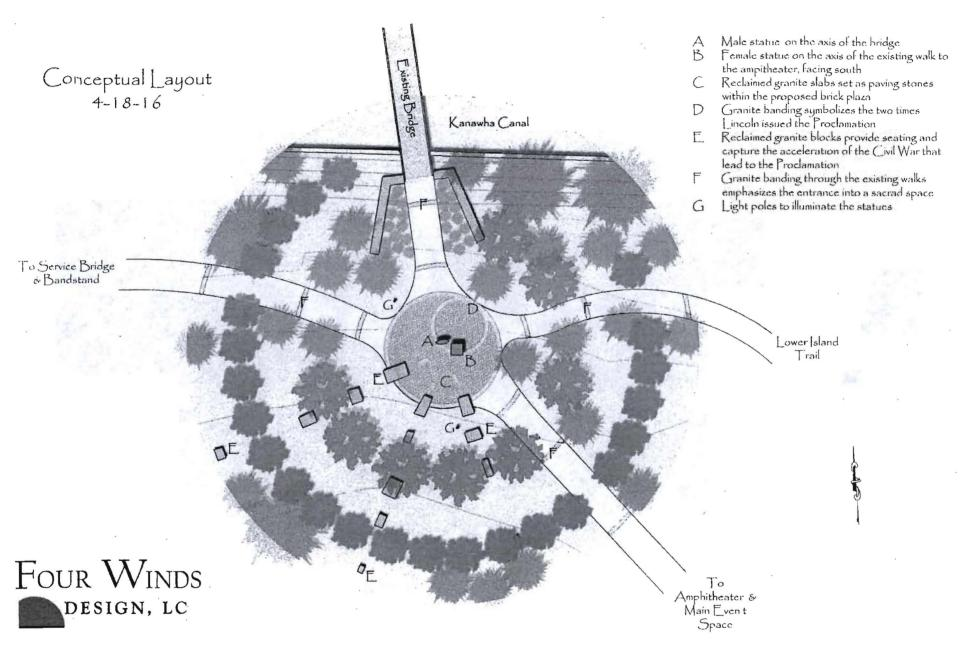
c: Mayor Dwight C. Jones
Delegate Jennifer L. McClellan
Lisa Sims, Venture Richmond
Mark Kronenthal, Chief of Staff
Allen Jackson, City Attorney
Peter L. Downey, DCAO-Economic & Community Development
Debra Gardner, DCAO-Human Services
Mark Olinger, Director-Planning & Development Review





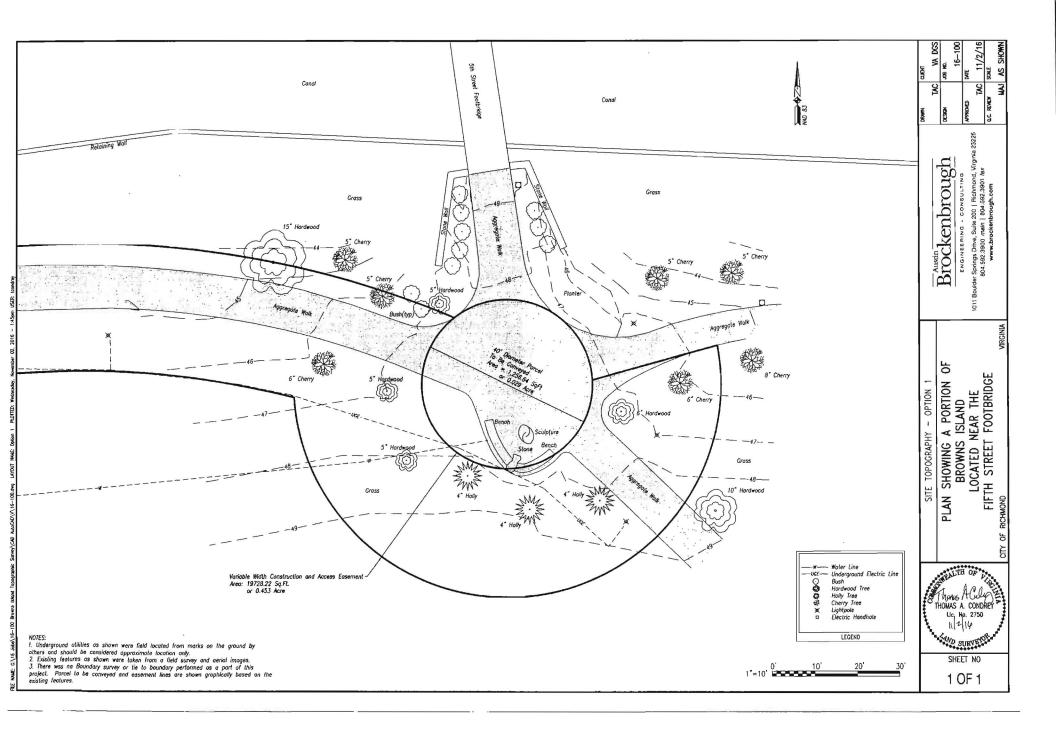
Emancipation Proclamation Monument Richmond, Virginia
Higgins & Gerstenmaier, Landscape Architects

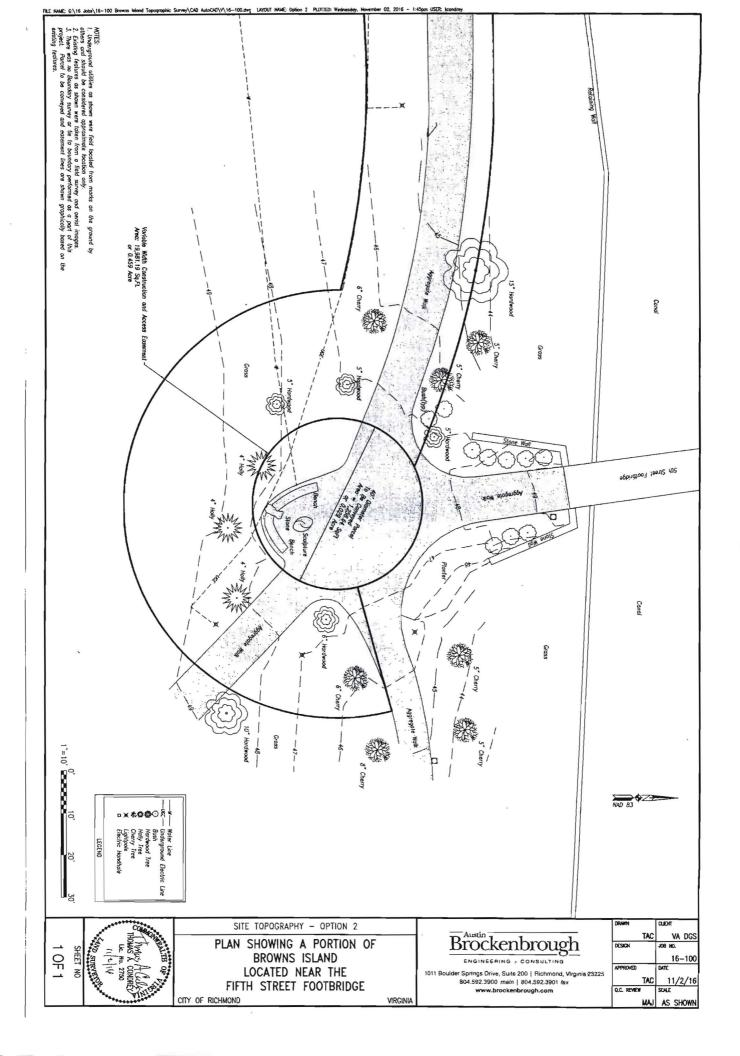


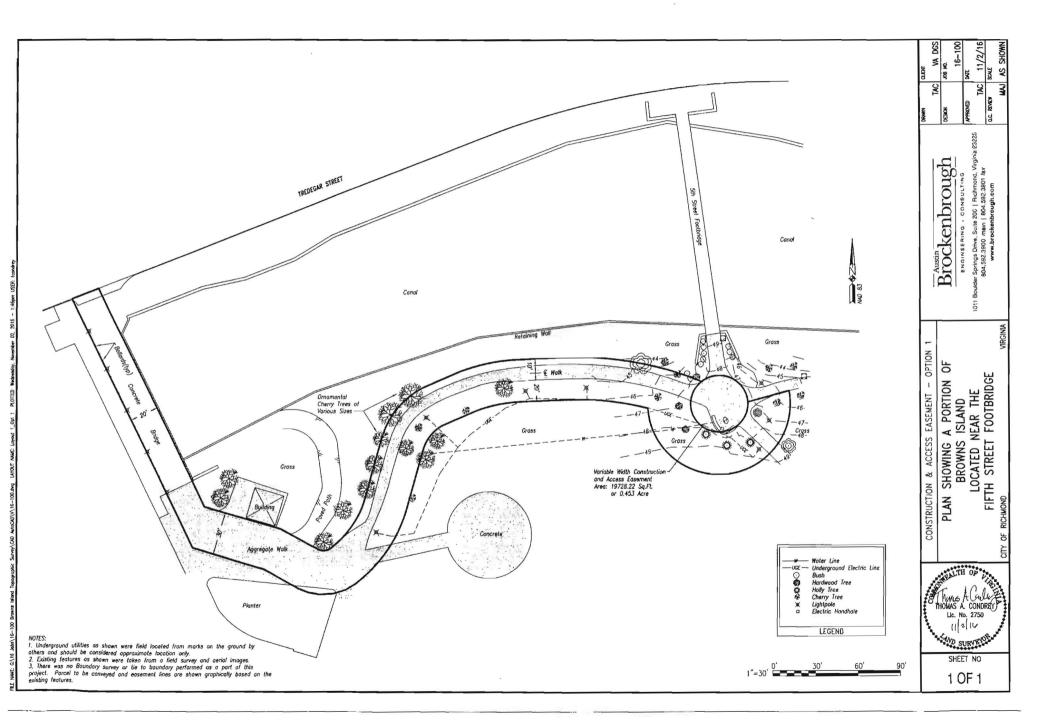


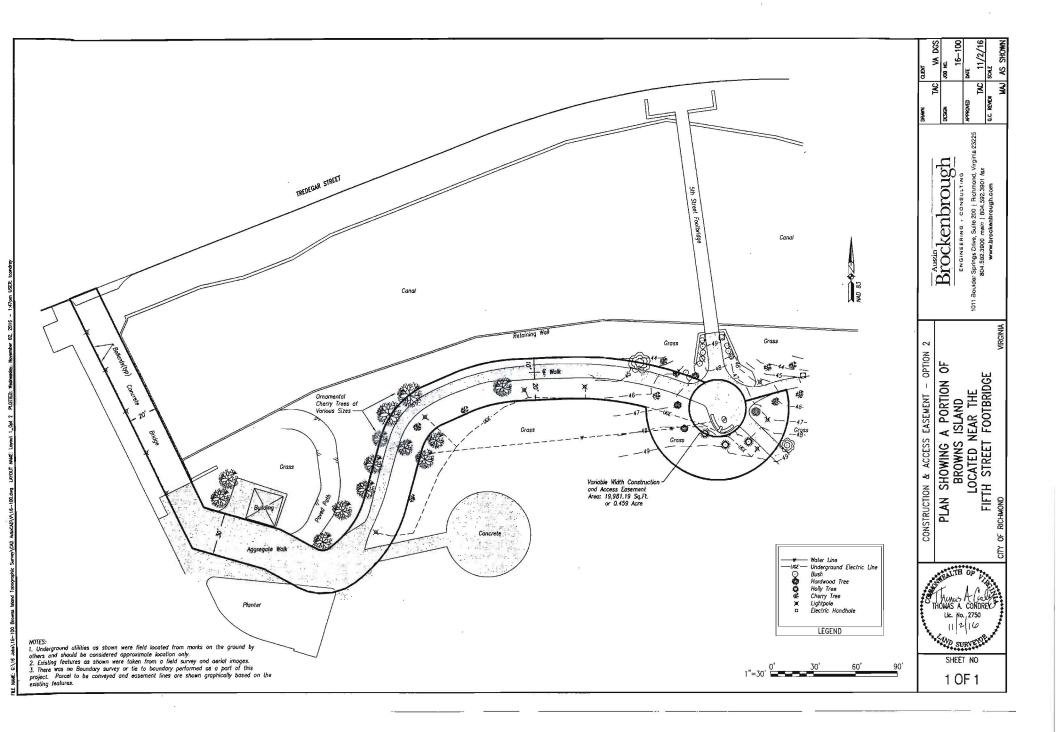
Main brick plaza measures 40' in diameter, same as current space.

Tree planting, granite walk banding and granite blocks extend spacial feeling of the monument area to 160' in diameter.









Option 1

Parcel to be conveyed:

Beginning at a point on the south side of the Kanawa Canal, approximately 49.8 feet from the south edge of the 5th Street footbridge and 2.9 feet west of the bridge centerline extended; said point being the center of a circle with a 20-foot radius. Circle contains an area of 1256.64 square feet.

Center of Parcel located at Latitude 37°32'04.846", Longitude 77°26'35.929"

Easement:

Beginning where the eastern edge of the parcel to be conveyed intersects the southern edge ,extended, of a sidewalk that's meanders eastward along the south side of the canal, a construction and access easement is offset 30' from the edge of the parcel, said easement continues around the southern side of the parcel until it reaches a point 20 feet south of the existing sidewalk that meanders westward along the south side of the canal, thence easement line continues along the centerline of the existing sidewalk, spanning 10' north of the centerline and 20' south of the centerline until it reaches a point where the sidewalk reaches an open area of concrete, thence the easement line is located across the concrete area from the northern edge of concrete to a line 30' south of that edge to a place where it meets a concrete bridge that spans the canal, thence along the concrete bridge, the easement being 20 feet in width from the eastern edge of the bridge to a line that is located 20' west, to the curb line of Tredegar Street where the easement terminates. Construction and Access Easement contain an area of 19,728.22 square feet.

Option 2

Parcel to be conveyed:

Beginning at a point on the south side of the Kanawa Canal, approximately 53.4 feet from the south edge of the 5th Street footbridge and 3.6 feet west of the bridge centerline extended; said point being the center of a circle with a 20-foot radius. Circle contains an area of 1256.64 square feet.

Center of Parcel located at Latitude 37°32'04.808", Longitude 77°26'35.932"

Easement:

Beginning where the eastern edge of the parcel to be conveyed intersects the southern edge ,extended, of a sidewalk that's meanders eastward along the south side of the canal, a construction and access easement is offset 30' from the edge of the parcel, said easement continues around the southern side of the parcel until it reaches a point 20 feet south of the existing sidewalk that meanders westward along the south side of the canal, thence easement line continues along the centerline of the existing sidewalk, spanning 10' north of the centerline and 20' south of the centerline until it reaches a point where the sidewalk reaches an open area of concrete, thence the easement line is located across the concrete area from the northern edge of concrete to a line 30' south of that edge to a place where it meets a concrete bridge that spans the canal, thence along the concrete bridge, the easement being 20 feet in width from the eastern edge of the bridge to a line that is located 20' west, to the curb line of Tredegar Street where the easement terminates. Construction and Access Easement contain an area of 19,728.22 square feet.